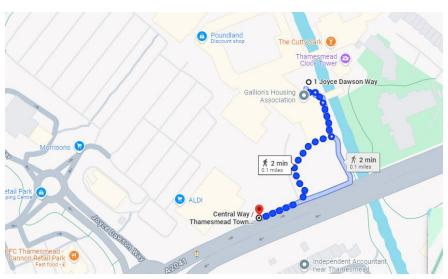
## A Ballard of Thamesmead - Photo Route

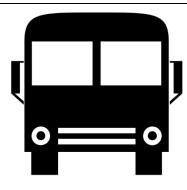


Address:

Thamesmead Clocktower, 26 Meadowford CI, London **SE28 8GG** 

what3words.com/tile.locker.pipe





Bus Stop B Central Way / Thamesmead Town Centre coming from Woolwich



Buses









**Bus Stop** Watersmeet Place Coming from Abby Wood



Buses












Plan Your Journey:

Visit www.tfl.gov.uk

## Route from Bus Stop Watersmeet Place coming from Abby Wood



Get off the bus at Watersmeet Place and turn back towards the roundabout.



Cross Hutchins Road at the roundabout and continue down Central Way.



Cross Central Way at the traffic lights and turn right towards bus stop B.



At Bus stop B continue straight on Central Way.

Follow route below.

## Route from Bus stop B Central Way / Thamesmead Town Centre



Get off the bus at Bus stop B Central Way / Thamesmead Town Centre.

Continue straight on central way in the same direction as the buses.



Cross the entrance to the car park and turn left.



Follow the path around to the right towards the Peabody building.



Continue on the path towards the canal with the Peabody building on your left.



Turn left when you get to the canal.



Continue towards the town center and clock tower.



You will arrive at A Ballard of Thamesmead.

## **Route from Morrison Car Park**



Make your way between Iceland and the Optitans.



Continue through the covered shopping parade.



A Ballard of Thamesmead will be at the end of the shopping parade.